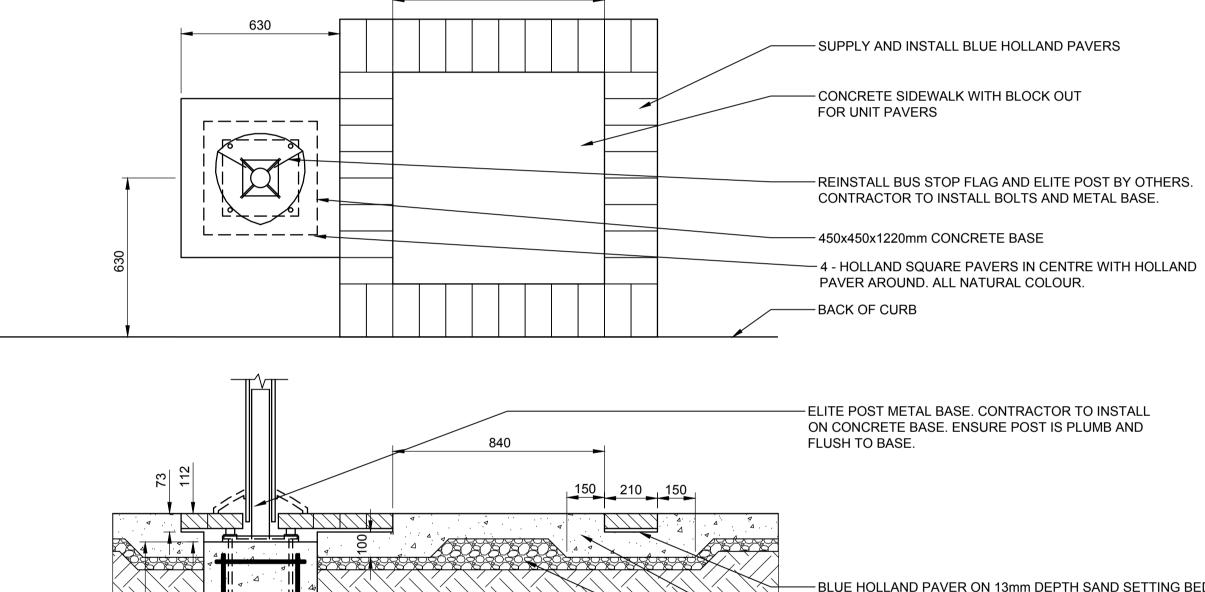
TEMPORARY WIDENING ON CORYDON AVENUE FOR STAGING



-BLUE HOLLAND PAVER ON 13mm DEPTH SAND SETTING BED. - CONCRETE SIDEWALK WITH BLOCK OUT FOR UNIT PAVERS - GRANULAR LEVELING COURSE (50mm MIN.) - COMPACTED OR UNDISTURBED SUBGRADE COMPACTED AS PER SPECIFICATION -CONCRETE BASE, 450x450x1220 DEEP CONC PILE, R/W 4-15M VERT. 4-10M TIES, 25MPa CONCRETE TYPE 50 CEMENT. INSTALL BOLTS IN BASE.

OBTAINED FROM THE INDIVIDUAL UTILITIES

BEFORE PROCEEDING WITH CONSTRUCTION.

PROPOSEI

BUS STOP FLAG BASE CORYDON & CAMBRIDGE STOP # 60692 & UNIT PAVER INSERT

-

(32.231)

PROPOSE

EXISTING

LEGEND-PROFILE

 \longrightarrow

WARNING

IF POWER EQUIPMENT OR EXPLOSIVES ARE TO BE USED FOR EXCAVATION ON THIS PROJECT THE CONTRACTOR MUST: 1) NOTIFY THE GAS COMPANY OF THE PROPOSED LOCATION ÓF EXCAVATION.

2) TAKE PRECAUTION TO AVOID DAMAGE TO GAS COMPANY

SEE PROVINCIAL REGULATION 140/92 FOR DETAILS

WATERMAIN

HYDRANT

VALVE

LAND DRAINAGE SEWER

WASTE WATER SEWER

MANHOLE

CATCH BASIN

CURB INLET/CATCH PIT

TRANSIT STOP

GAS

LEGEND-PLAN

CULVERT

INSTALLATIONS.

<u> 150 WM</u>

ф

300 LDS_

250 WWS

0

 ∇

WHOLE NUMBERS INDICATE MILLIMETRES DECIMALIZED NUMBERS INDICATE METRES

+

(31.334)

EXISTING

 \longrightarrow

 \otimes

300 LDS

250 WWS

lacktriangle

PROPOSED

METRIC

HYDRO

M.T.S.

CONCRETE

ASPHALT

SIDEWALK

MILL JOINT

PROPERTY LINE

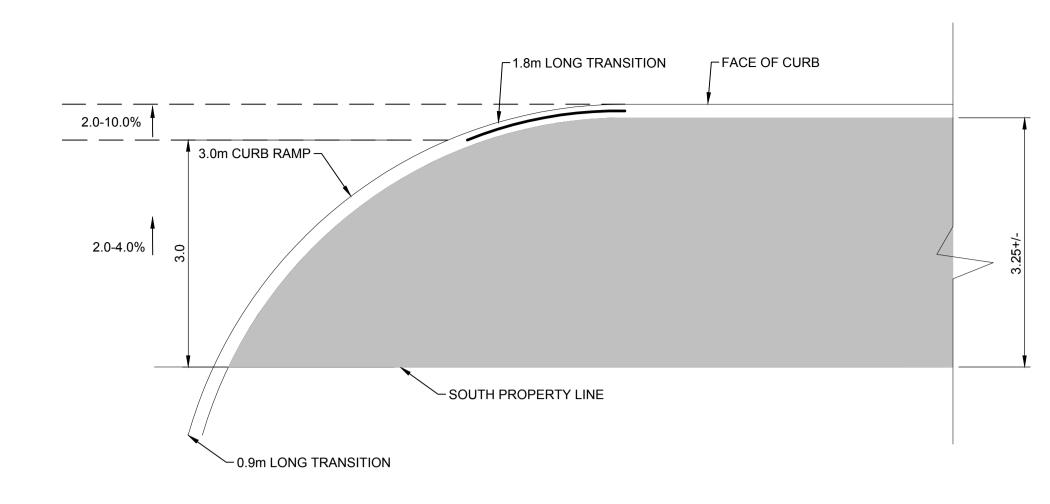
SURVEY BAR

DITCH

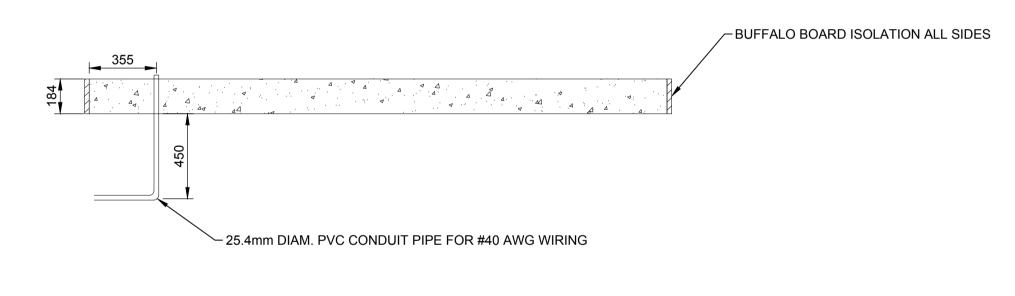
SIDEWALK RAMP

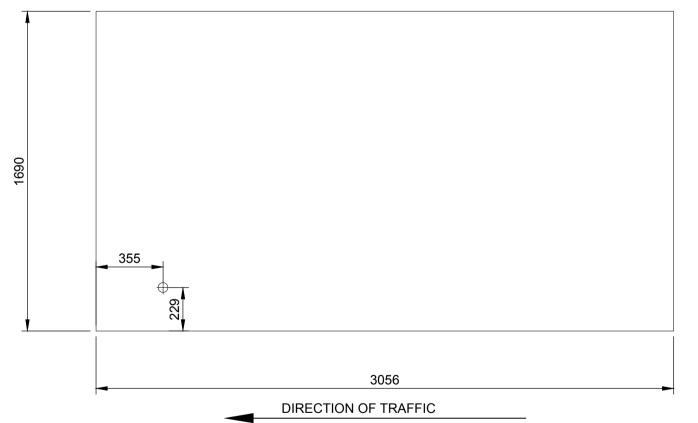
LEGEND-PLAN

ELEVATION



TAYLOR AVENUE PATHWAY CURB RAMP DETAIL





OUTFRONT MEDIA SHELTER BASE CORYDON AVENUE & CAMBRIDGE STREET STOP#60692

ENGINEERS GEOSCIENTISTS **MANITOBA** Certificate of Authorization Stantec Consulting Ltd. No. 1301

THE CITY OF WINNIPEG

PUBLIC WORKS DEPARTMENT

LOCATION APPROVED UNDERGROUND STRUCTURES SUPV. U/G STRUCTURES COMMITTEE DATE	B.M. ELEV.			Intec age Avenue, Winnipeg MB Canada .com	PRELIMINARY DRAWING
NOTE:			DESIGNED T.G.	CHECKED R.K.H.	NOT TO BE
LOCATION OF UNDERGROUND STRUCTURES AS SHOWN ARE BASED ON THE BEST INFORMATION AVAILABLE BUT NO GUARANTEE IS GIVEN THAT ALL EXISTING UTILITIES ARE SHOWN OR			DRAWN BY M.K.	APPROVED S.R.S.	USED FOR CONSTRUCTION
THAT THE GIVEN LOCATIONS ARE EXACT. CONFIRMATION OF EXISTENCE AND EXACT LOCATION OF ALL SERVICES MUST BE		22.22.44 .2.74	HOR. SCALE: 1:500	RELEASED FOR CONSTRUCTION:	CONSULTANT DRAWING NO.

VERTICAL:

2019/06/12

DATE

DATE

20.02.14 S.R.S.

DATE BY

0 ISSUED FOR TENDER

NO. REVISIONS

C-502

Winnipeg Engineering Division

2019-2023 STAFFORD/TAYLOR/CORYDON TENDER 1

MISCELLANEOUS SECTIONS & DETAILS

SHEET OF 54 55 CAD FILE DRAWING NUMBER 08020c-501-932.dwg CITY DRAWING NUMBER P-3525-44

EXISTING 53 / 932